City of Lawrence Oliver Partnership School

SMMA



Lawrence Public Schools: Educational Planning

Program of Spaces

UAO

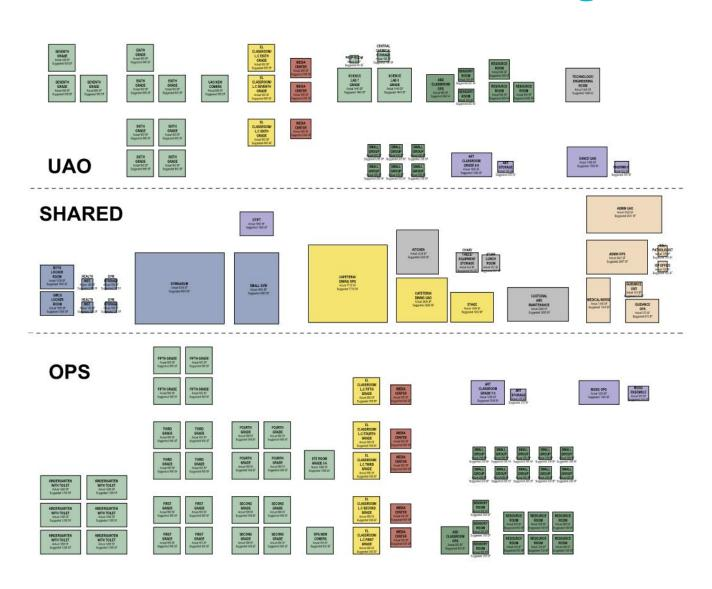
Grade Levels 6, 7 and 8

Shared

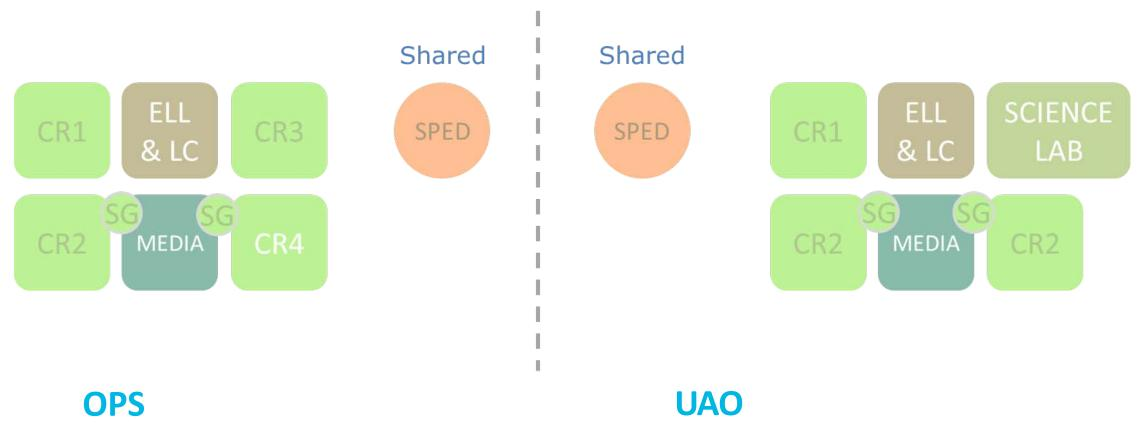
School & Community Uses

OPS

Grade Levels K-5



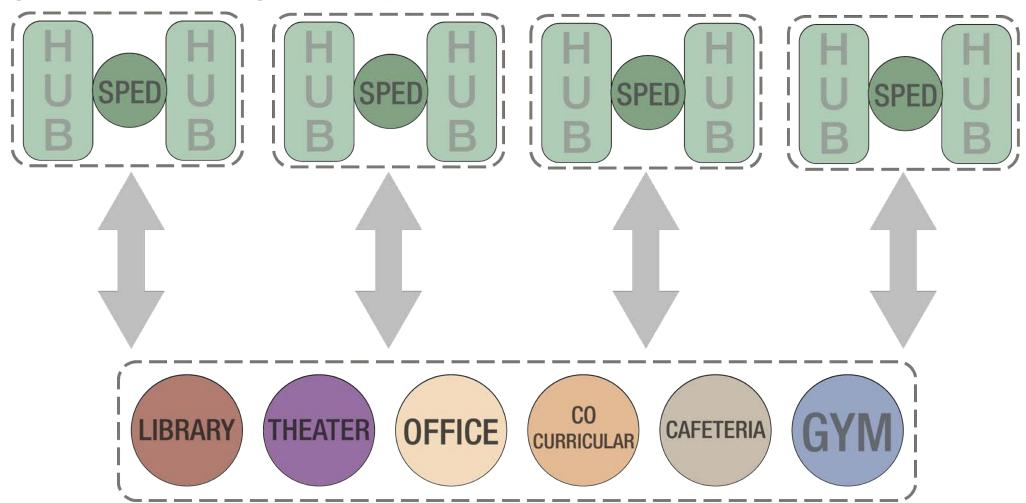
Neighborhoods/HUBS/Pods/Teams/Learning Commons



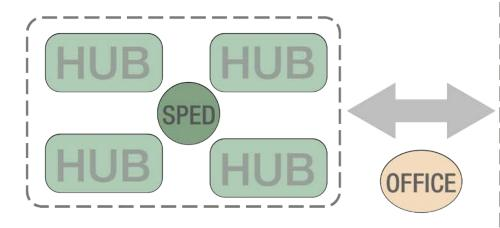
Grade Levels K-5 (6 Similar)

Grade Levels 7 and 8

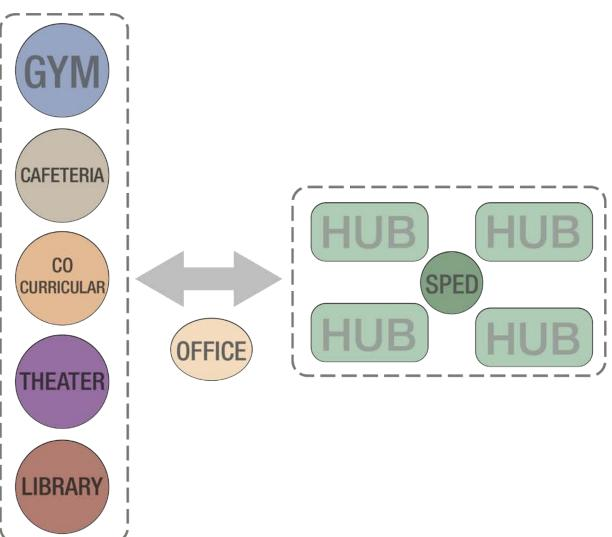
Organizational Diagrams Spine Scheme



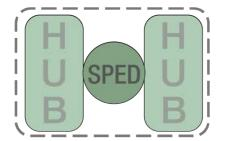
Organizational Diagrams

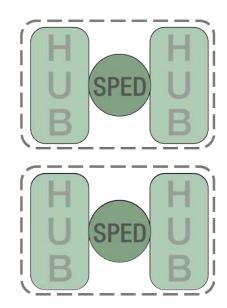


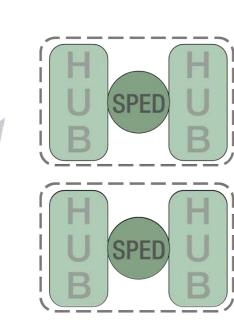
Bi-Nodal Scheme



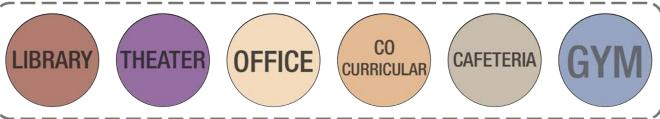
Organizational Diagrams







Courtyard Scheme



Stacking Diagrams














OPS









Stacking Diagrams

Floors

K

OPS

UAO

Stacking Diagrams

UAO 6 7 8 3
OPS 3 4 5 2
1

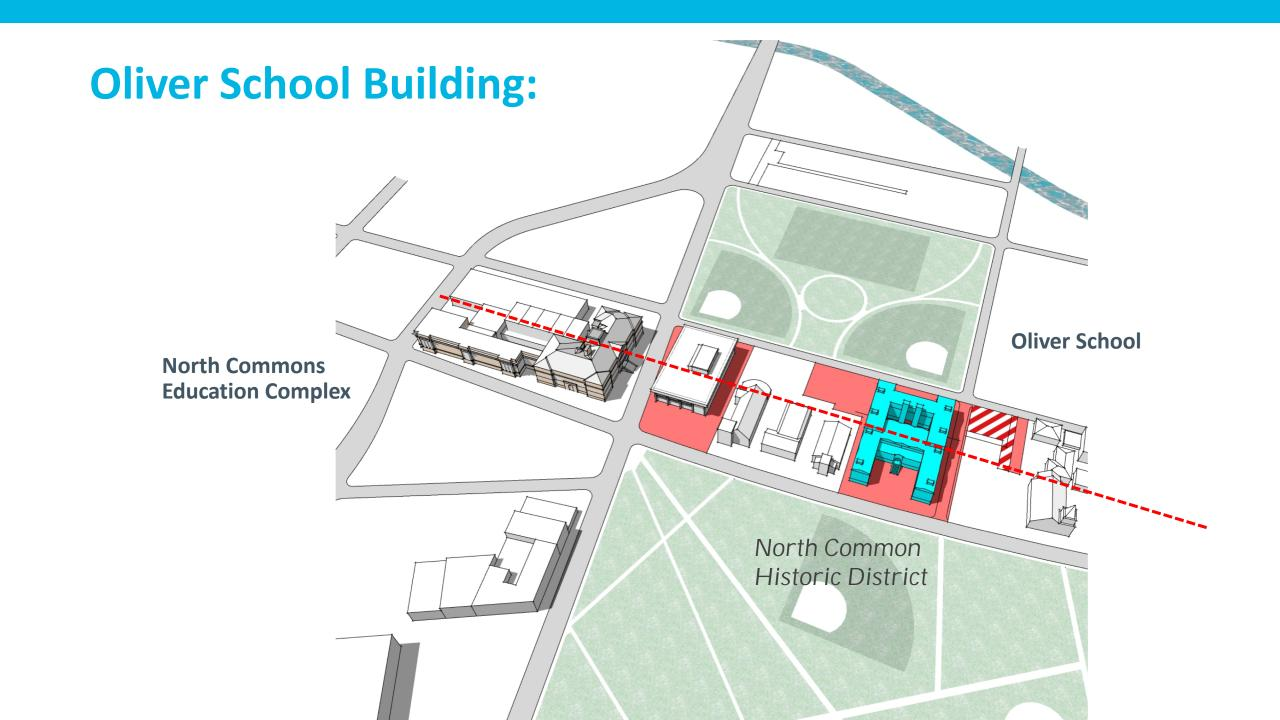
Stacking Diagrams

Floors UAO OPS

Stacking Diagrams


	7	8	Floors 4
UAO/OPS	5	6	3
	3	4	2
OPS	K	1 2	1







Oliver School Building


















Oliver School Building



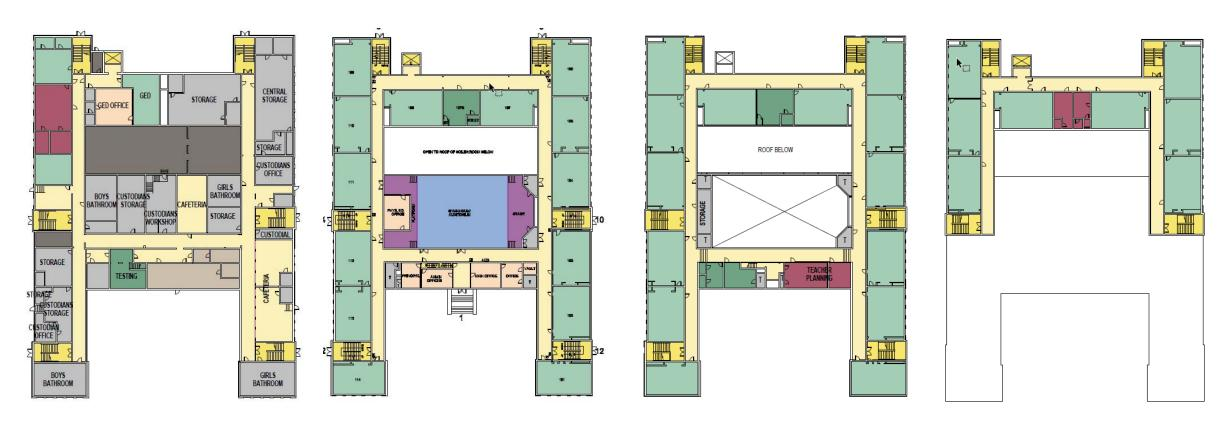






Oliver Partnership School Floor Plans

Existing program Plans




2

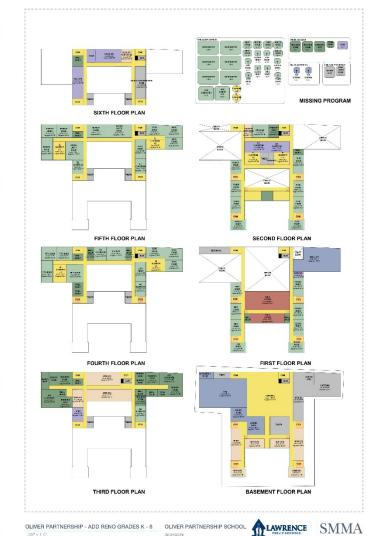
Oliver School Site PDP Options

- Code Upgrades Only (Accessibility, Life Safety, Seismic, Energy)
- Renovations (Code plus minor Academic upgrades without additions)
- Additions & Renovations (Code plus Major Academic upgrades with additions)
- All New Construction (?)

Oliver Elementary School MSBA PDP Options: Program Plans

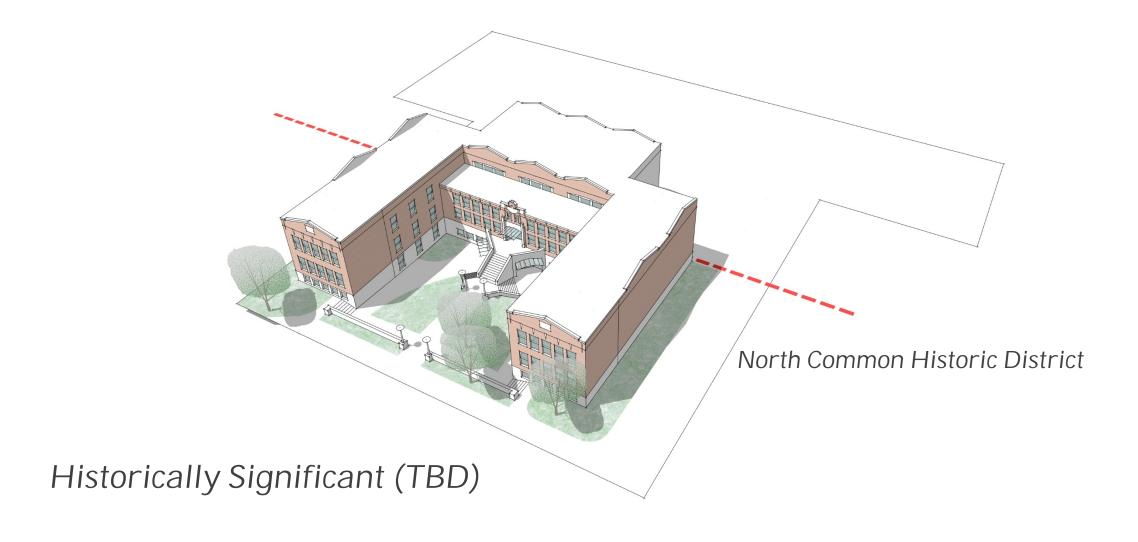


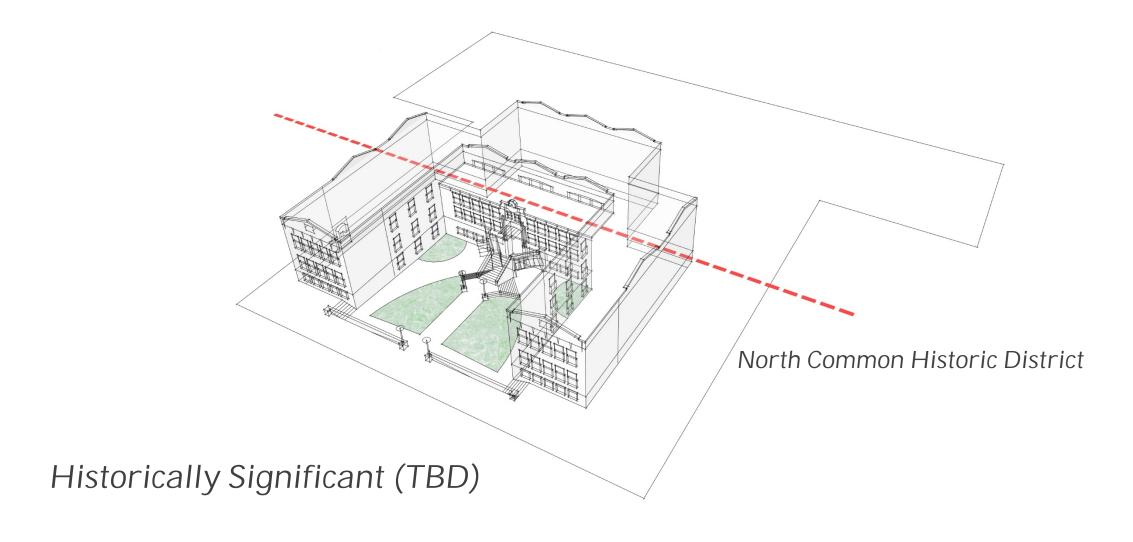




Existing









New Area =

Oliver School Site Considerations

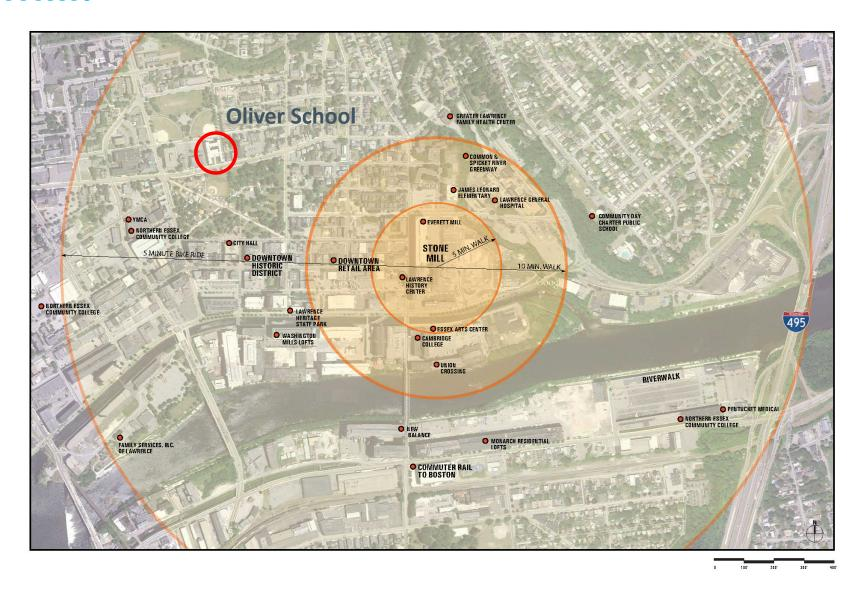
- Requires Swing Space for Children
- Full Program Does Not Fit
- Is Demolition Acceptable?
- Unique Renovation Costs Very Constrained Floor to Floor and Other Concerns
- No "Site" Program Capacity
- Program "Fit" and negotiations with MSBA
- Long Term Benefit for "Other" City Uses?

Swing Space: Locating Students During Construction O'Neill Park Campagnone Common







Stone Mill: < Half Mile to Stone Mill




Stone Mill Building








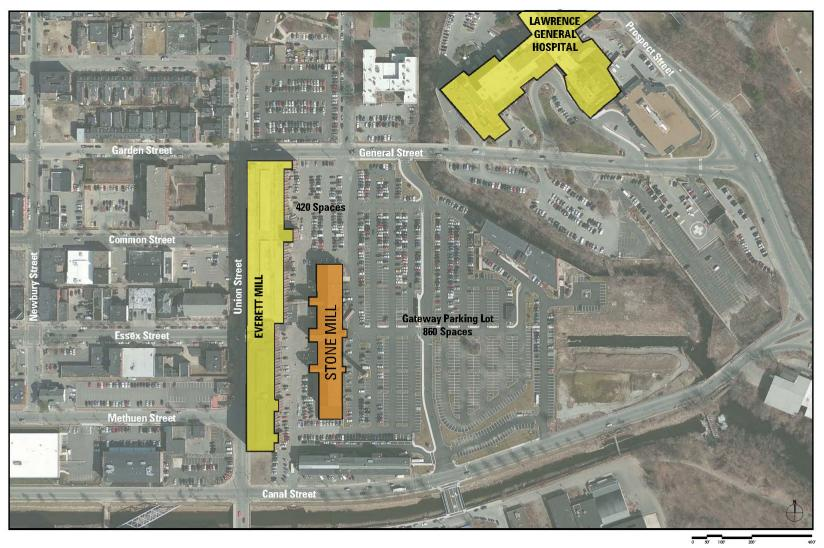
Stone Mill Overview & Impressions

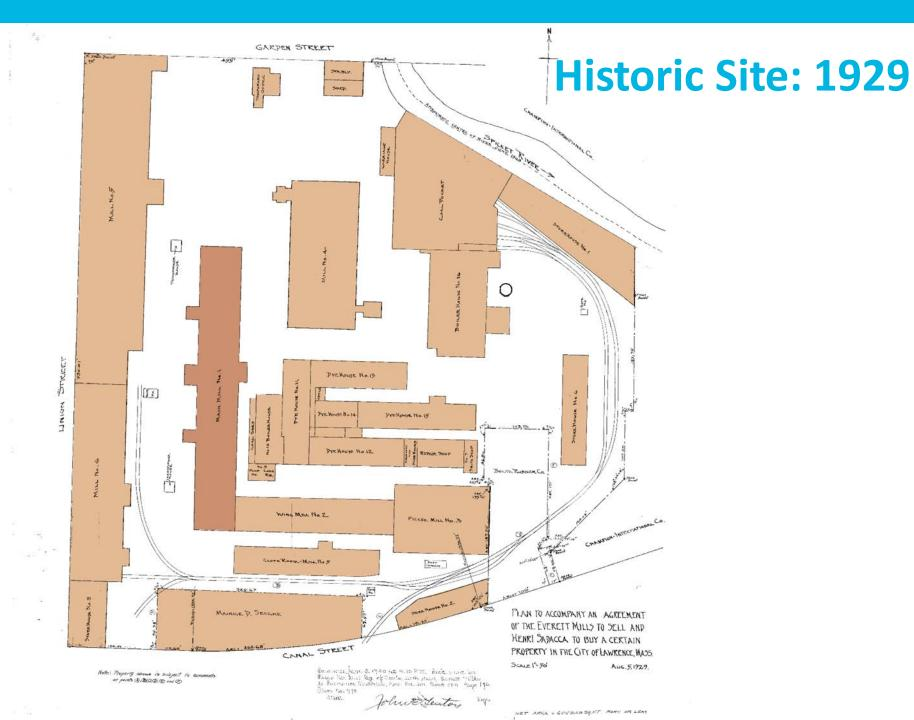


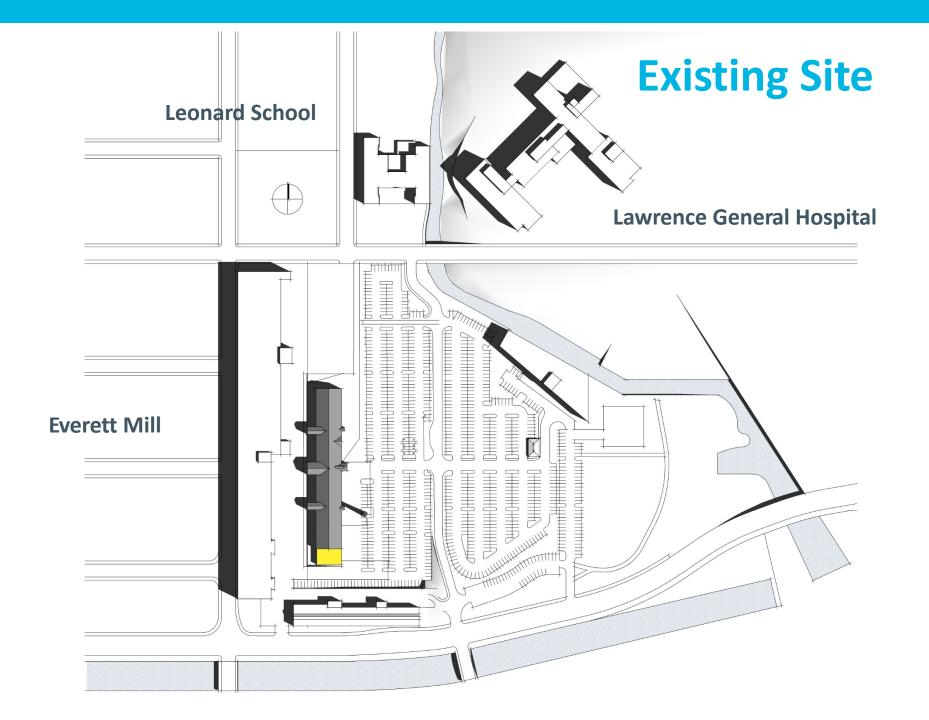


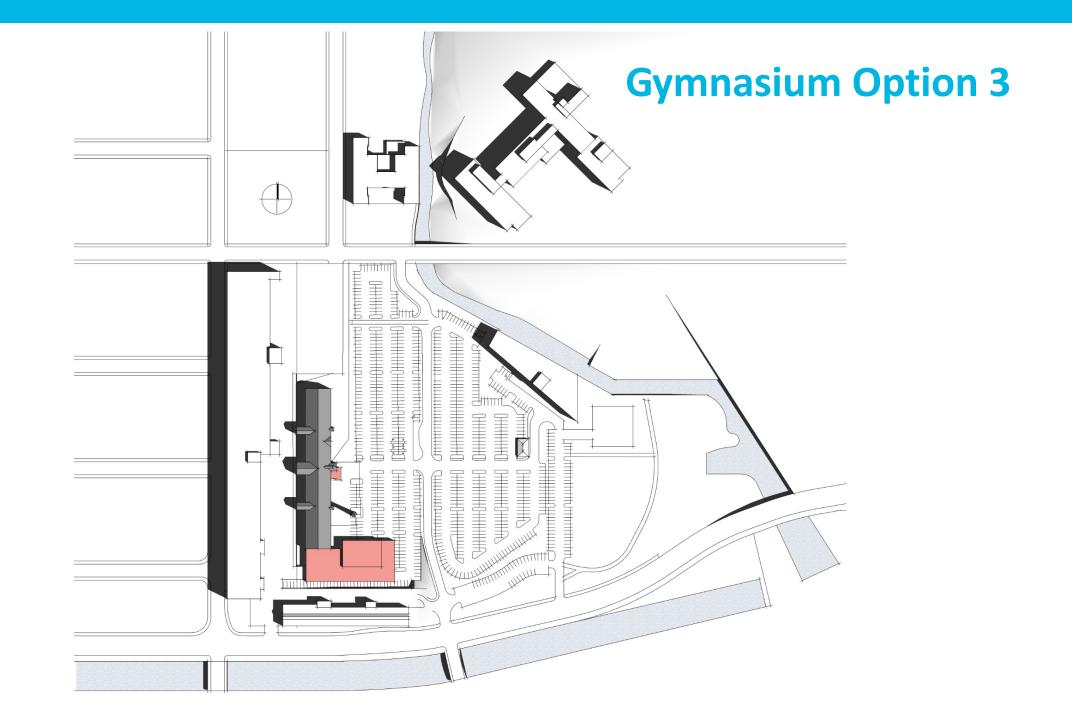


Stone Mill Overview & Impressions

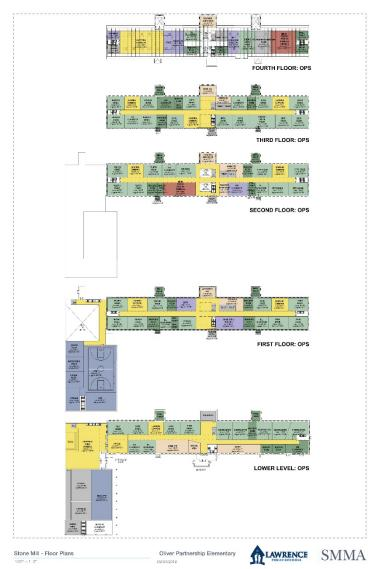


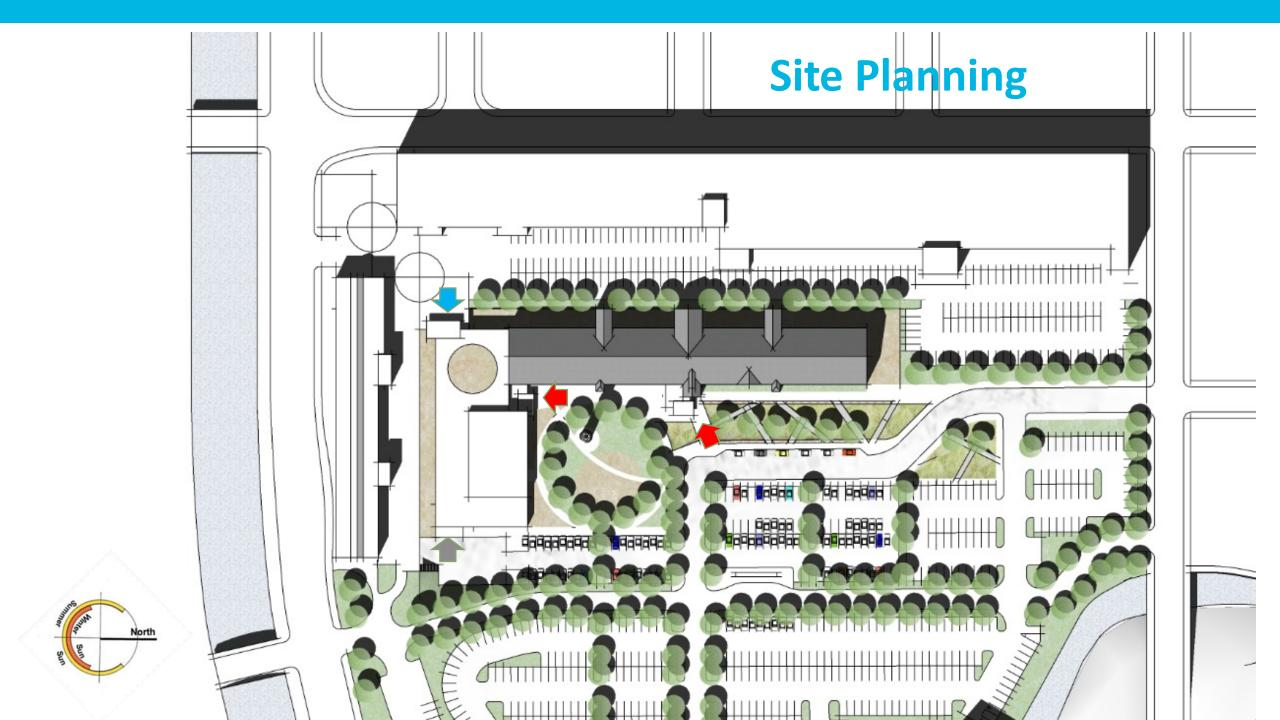






Oliver Elementary School MSBA PDP Options: Program Plans

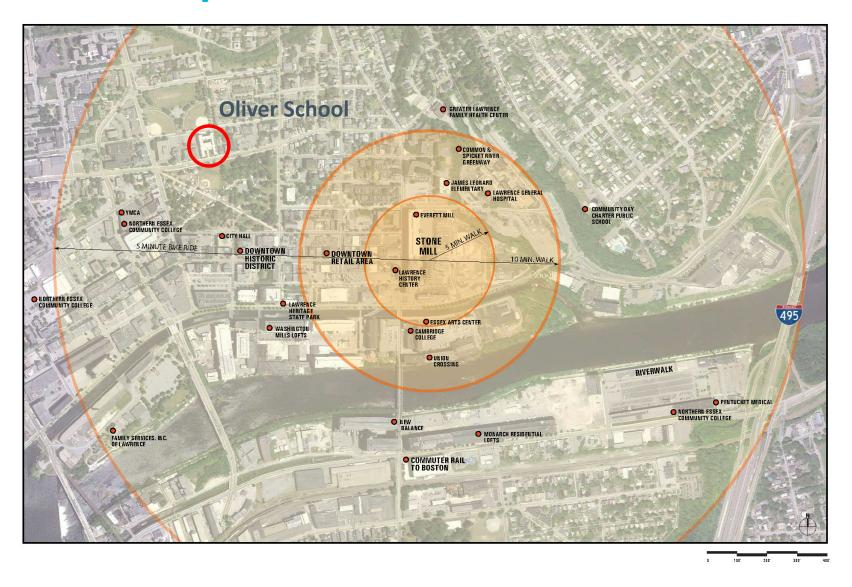






Stone Mill: Transportation

< Half Mile to Stone Mill



Stone Mill: Transportation

< Half Mile to Stone Mill

Current Oliver School (OPS & UPO) Attendance Zone Students:

o 0 > .5 Miles: 102 Students

.5 > 1 Miles: 426 Students

o 1 > 1.5 Miles: 248 Students

• 1.5 > 2 Miles: 5 Students

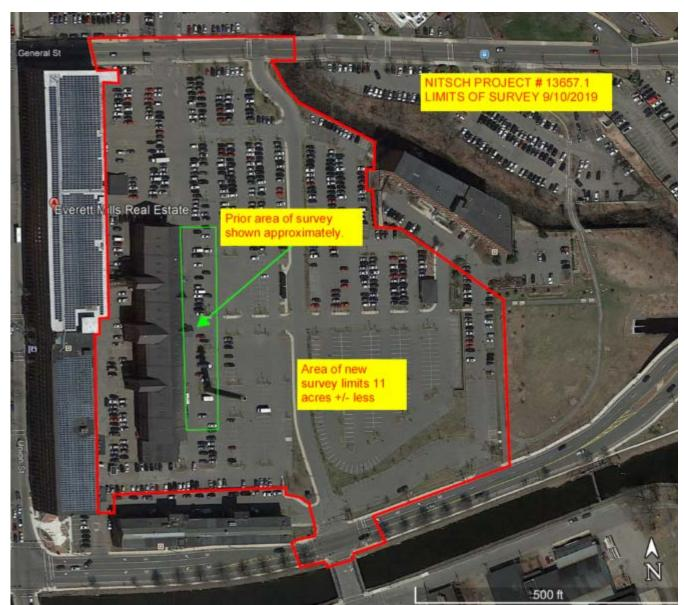
> 2 Miles: 0 Students

Stone Mill Site Considerations

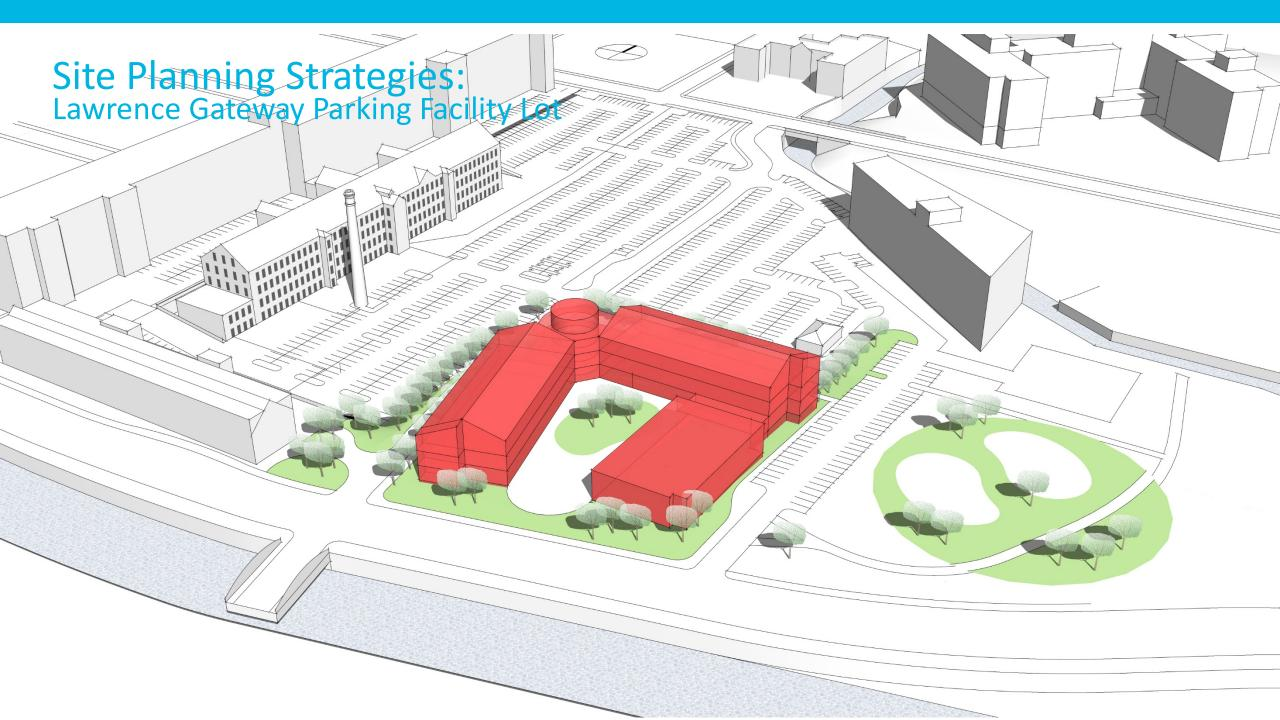
- Exciting and Positive Reuse of Iconic City Architecture
- Positive Impact to City Gateway (Social, Environmental and Visual)
- Purchase costs
- Unique Renovation Costs
- Potential Schedule Impacts
- Site Program Capacity
- Parking, Traffic & Mobility Space
- Program "Fit" and negotiations with MSBA
- Site Environmental

Alternative Site Option Review

 Lawrence Gateway Parking Facility Lot







Site Planning Strategies: Lawrence Gateway Parking Facility Lot





Gateway Parking Facility Site Considerations

- Positive Impact to City Gateway (Social, Environmental and Visual)
- No Purchase Costs
- Schedule Benefits
- Program Specific "Fit"
- Site Program Capacity
- Parking, Traffic & Mobility Space
- Site Environmental



